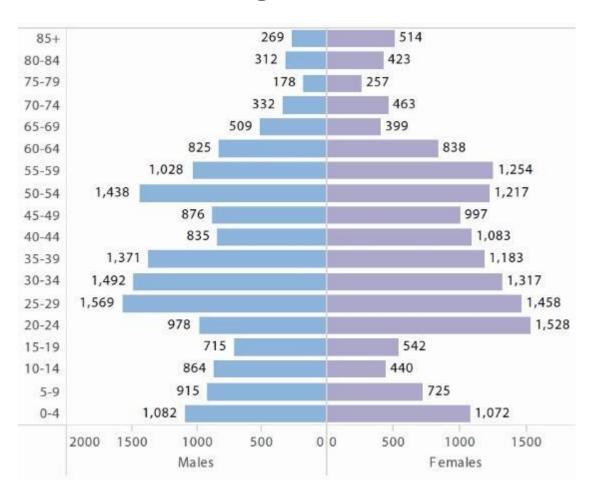


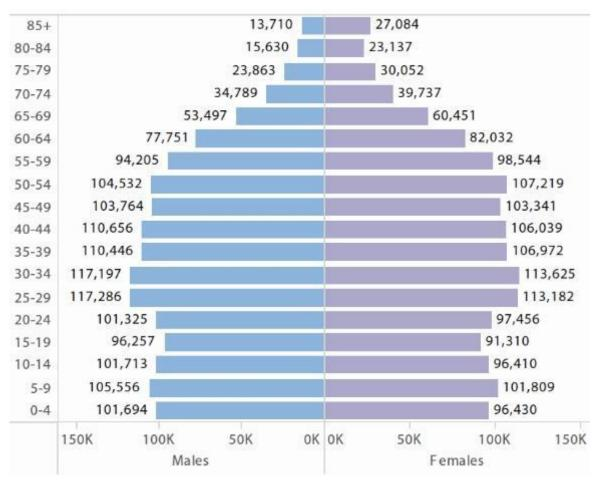
Englewood:

Englewood is a small, comfortable community just south of Denver with a diverse population of 30,255. Englewood's central location in the Denver Metropolitan area and handy access via highways and public transportation makes it easy for, businesspeople, visitors, and residents of all ages to get around. Englewood is known for its eclectic array of businesses and its focus on the arts. The community also has excellent recreational resources, from bike paths to neighborhood parks to award-winning recreation facilities.

Englewood



Region







Final Draft
September 2, 2015



KAISER PERMANENTE. thrive



























Boomer Bond Assessment Tool























Boomer Bond Assessment Tool

Mobility and Access-

walkable neighborhoods, transportation options, driver safety for older adults

Community Living-

gathering spaces and parks, older adult engagement in civic and volunteer opportunities, helping older adults enter or remain in the workforce, community amenities, security, emergency preparedness for older adults

Housing-

available, affordable and visitable housing options for older adults

Support Services-

programs to maintain quality of life, independent living or safety; preventive health care services, home maintenance assistance for older adults



Mobility and Access

A LOT of improvement improvement improvement needed needed needed FULLY

Public Sidewalk System



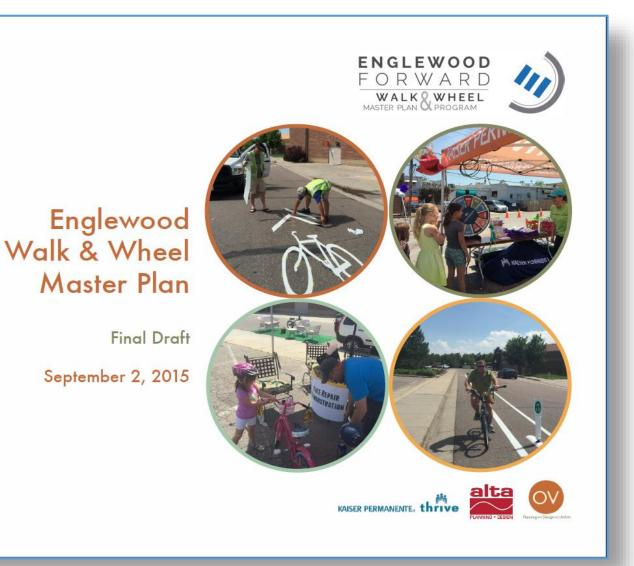
EXISTING Street and Intersection Design Elements



EXISTING Bus Stops and Transit Stations Design Features









Englewood Walk & Wheel Master Plan



The plan's purpose was to evaluate the City's current walking and bicycling conditions and activity, as well as to develop recommendations for bicycle and pedestrian infrastructure and programs that improve safety, increase connectivity and transportation options, and encourage greater walking and biking among Englewood residents.

Transformative Pedestrian Improvements

Broadway corridor from US 285 to Dartmouth:

Enhance pedestrian scale way finding signage between CityCenter LRT Station and the hospital district:

Improved pedestrian corridors along Kenyon, Sherman, and Bannock:






Programmatic Recommendations

Establish a sub-committee or special citizen group to be the voice of walking & biking in Englewood and continue the dialogue between citizens and policy makers;

Seek community partners to promote increased walking and biking within the community;

Increase visibility of walking and biking through events, programming and educational opportunities;

Encourage the "interested but concerned" through the addition of new facilities





Englewood Forward Comprehensive Plan

6 Themes:

Live Work Shop Move Learn Play

13 Neighborhood Areas:

Downtown/Englewood Station Area
Medical District Area
Oxford Station Area
South Platte River Area
Cushing Park Area
Bates-Logan Park Area
Jason Park /Maddox Area

South Broadway Heights Area Baker Park Area Romans Park Area Centennial Park Area Belleview/Brookridge Area Duncan Park Area



Theme: Move

Current and future Englewood residents will enjoy safe walking and bicycling connections to transit, the central business district, neighborhood-serving businesses, parks and recreational facilities, and schools.



Goals & Objectives

Goal Move-3: Improve the pedestrian and bicycle environment throughout the City.

Objective Move-3.1. Provide safe and comfortable pedestrian facilities that are ADA compliant to connect public places and encourage pedestrian activity and active daily living.

Objective Move-3.2. Incorporate high-quality aesthetic design elements in all new transportation facilities, including landscape and safety elements.

Objective Move-3.3. Develop a Pedestrian and Bicycle Citizen Advocacy Group to promote walking and wheeling within the community and prioritize implementation of walking and wheeling improvements.



Goals & Objectives

Objective Move-3.4. Promote walking and biking through educational programming and increased awareness of travel options and active lifestyles in Englewood.

Objective Move-3.5. Increase the presence and visibility of pedestrian and bicycle facilities and connections throughout the City.

Objective Move-3.6. Improve bicycle facilities and infrastructure in strategic locations throughout the City.

Objective Move-3.7. Implement a wayfinding system to improve access to and through the City.



Thank You!





Englewood

Harold J. Stitt, AICP
City of Englewood
Community Development Department

303 762-2341 hstitt@englewoodgov.org