

Edgewater School Transportation PlanRegional Transportation Committee, July 16, 2024

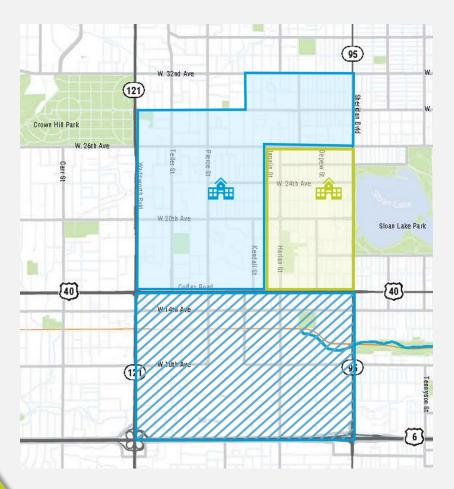


Project overview

- DRCOG's first pilot communitybased transportation plan
- Improve safety and traffic around Edgewater and Lumberg Elementary Schools
- Address school transportation needs with recent closure of Molholm Elementary School



Lumberg Boundary









Shifts in student enrollment

Enrollment changes between the 2022/2023 and 2023/2024 school years:

Edgewater Elementary

11%

Lumberg Elementary







Equity considerations

- More than 50% of families speak
 Spanish at home
- Elevated economic, demographic, and mobility challenges exacerbated by the closure of Molholm Elementary.
- Much of the southern half of the study area scores in the highest quartile of the equity index for the entire DRCOG region.





Transportation Network

- Narrow sidewalks and limited high comfort bicycle lanes in area surrounding schools.
- Crossing Colfax, walking, rolling, or biking to school. 20th Ave, and 26th Ave may be barriers to safe crossings for those
- Local roads immediately surrounding schools have lower traffic volumes and speeds.





Transportation Safety

- Concentration of crashes on Colfax Ave – concern especially for pedestrians.
- 8 of 13 injury crashes in Edgewater 2017-2021 involved a pedestrian or bicyclist.
- Over 75% of injury crashes occurred at an intersection.





Four phases

Phase one: Spring – Summer 2023

• Gathered perspectives on current conditions, needs, and experiences from school students, parents/guardians, and community members.

Phase two: Fall 2023

 Gathered parent perspectives on current transportation needs and experiences for the new school year.

Phase three: Winter 2024

 Gathered perspectives on draft recommendations and evaluated perceptions around a future pop-up demonstration project

Phase four: Spring 2024

 Conducted the pop-up demonstration project, gathered input on the pop-up, and shared final plan.

Innovative Community Engagement Strategies

- Attending community events.
- Social pinpoint website.
- Bilingual engagement & meetings.
- Community walk audit.
- Contract with Edgewater Collective to support engagement.
 - Focus on engaging Spanish speaking families.
- Compensation for focus groups.
- Childcare and food for focus groups.
- 3 transportation planning sessions with elementary & middle School Students.



Evaluating the process

Website views: 830

Website visitors: 452

• Number of mentions in news outlets: 2

• Number of total survey responses: 195

 Percent of survey participation by those with limited English proficiency or choosing Spanish as their language of choice: 50%







Types of recommendations

- Engineering
 - Parking
 - Operating procedures
 - Loading zones
 - Curbside management
 - Traffic engineering
- Engagement & Encouragement
- Education



We make life better! We make life better! DENYER REGIONAL COUNCIL OF GOVERNMENTS

COMMUNITY TRANSPORTATION PLAN: EDGEWATER

Recommendations for Edgewater Elementary School

PLAN DE TRANSPORTE COMUNITARIO: EDGEWATER

recomendaciones para escuela primaria Edgewater



LEGEND / LEYENDA

Parking / estacionamiento
Loading zone / la zona del paradero







COMMUNITY TRANSPORTATION PLAN: EDGEWATER

Recommendations for Lumberg Elementary School

PLAN DE TRANSPORTE COMUNITARIO: EDGEWATER

recomendaciones para escuela primaria Lumberg

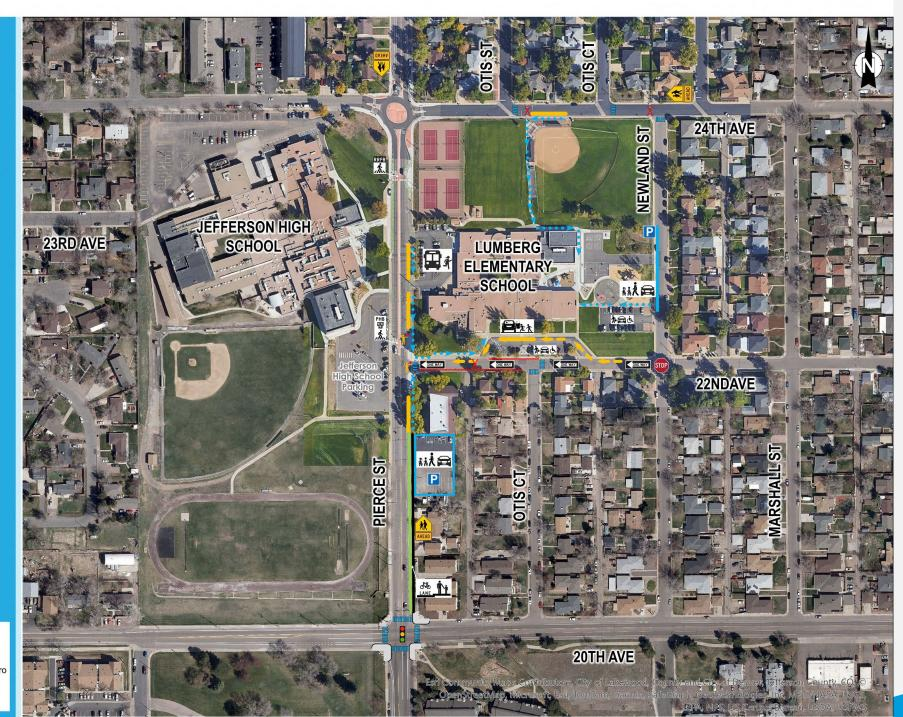


LEGEND / LEYENDA

Parking / estacionamiento

Loading zone / la zona del paradero
Sidewalk / acera

Bike Lane / carril bici









April 9th - present

Goal: to enhance safety, traffic flow, and efficiency in parent pick-up and drop-off processes.





- One-way conversion of W 22nd Ave. from Newland St. to Pierce St.
- New hug-and-go drop-off / pick-up operation
- Relocated crossing guard





Piece Street: Preventing left-hand turn

- Already prohibited
- Now physically prohibited



Feedback

- Generally positive
- Slowing speeds, safer and more pleasant for pedestrians and bicyclists.
- Concern from residents on Otis St. with seeing increased traffic and finding it inconvenient for traveling south.
- School families using alley in-between Pierce St. and Otis St.



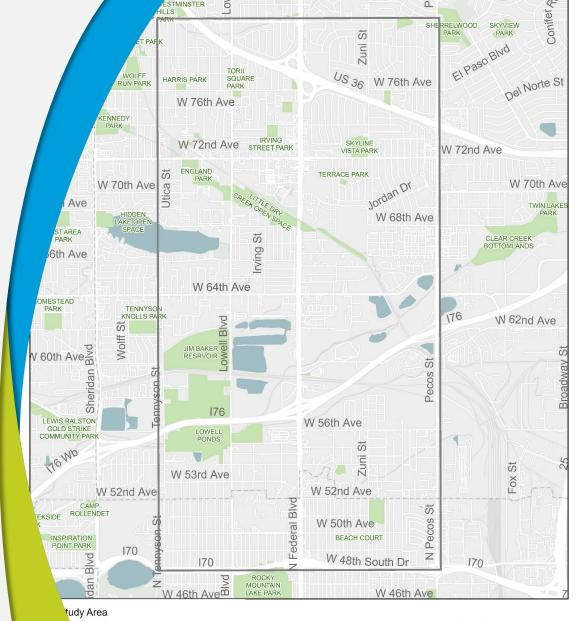
Lessons Learned

- Value of having community-based organization involved.
- The need to continue to explore creative engagement strategies.
 - Building internal DRCOG policies and practices.
- The usefulness of temporary pop-up projects.
- The need to clarify roles between consultants, nonprofits, local jurisdiction and DRCOG.
- The need to stay flexible with timelines and strategies.



Community-Based Transportation Planning

- North Federal Community Transportation Plan
 - Community along Federal Boulevard roughly between W 50th Avenue and W 80th Avenue.
 - Focus on microtransit or other small area mobility services.
 - Adams County & Westminster.
 - Partnership with Growing Home.
 - March 2024 Spring 2025.





Upcoming projects

- 5 New Projects
 - 303 Artway & Montbello Loop Implementation Plan procurement this summer
 - Brighton Core City Study procurement this summer
 - 92nd Corridor Study, Pecos to Federal procurement this fall
 - Pecos Corridor Study procurement this winter
 - Commerce City Microtransit Study procurement early 2025



Thank you!

Nora Kern, Subarea and Project Planning Program Manager, nkern@drcog.org

Lauren Kirgis, Multimodal Transportation Planner, lkirgis@drcog.org

If you have difficulty using this document's content, please email access@drcog.org or call 303-455-1000. Please expect a response within 72 hours (three business days).